

Route Guide & Hazard Awareness

ROMFORD MARKET - BARKING - UPTON PARK PLAISTOW - CANNING TOWN STATION





CONTENTS

THINGS TO REMEMBER

Jot down notes to help you on route 5.

3

FULL ROUTE 5 MAP

Between Canning Town and Upton Park.

4

FULL ROUTE 5 MAP

Between Upton Park and Barking.

5

FULL ROUTE 5 MAP

Between Barking and Goodmayes Park.

6

FULL ROUTE 5 MAP

Between Goodmayes Park and Becontree.

7

FULL ROUTE 5 MAP

Between Becontree and Rush Green.

8

FULL ROUTE 5 MAP

Between Rush Green and Romford Market.

9

RUNNING LIGHT

From River Road Garage to and from Canning Town.

10

RUNNING LIGHT

Garage to and from Romford Market.

Ш

IN SERVICE

Route guide From Romford Market to Canning Town Bus Station.

12

IN SERVICE

Route guide From Canning Town Bus Station to Romford Market.

13

CANNING TOWN

Curtailment point, bus station and map.

14

HERMIT ROAD Curtailment point

Curtailment point and map.

15

PLAISTOW

Curtailment point and map. Turning point only.

16

UPTON PARK

Curtailment point and map.

17

EAST HAM

Wellington Road curtailment point and map.

18

CONTENTS

THIS GUIDE IS
DESIGNED TO
ASSIST YOU ON
ROUTE 5.
ENJOY!

EAST HAM

Ron Leighton Way curtailment point and map.

19

BARKING ROAD

London Road curtailment point and map.

20

BARKING STATION

Curtailment point and map.

21

BENNETTS CASTLE LANE

Curtailment point and map.

22

FIVE ELMS ROAD

Curtailment point and map. Turning point only.

23

BECONTREE HEATH

Curtailment point and map.

24

RONEO CORNER

Curtailment point and map. Turning point only.

25

ROMFORD STATION

Curtailment point and map.

26

ROMFORD MARKET

Curtailment point and map.

27

LOCAL HAZARDS

Hazards to be aware of and other points to note.

LOCAL HAZARDS

Hazards to be aware of and other points to note.

CODES & PROCEDURES

Facility codes, curtailment abrv & emergency radio procedure.

0	0		۰		0		0	• •	0	0		0	0 0	0	0 0	 0	0 0	0		0	0	 ۰	0 1	 ۰	• •	0	0 0	0	 ۰		•	• •	•	• •		 ۰	• •	۰		0		0	• •	Þ
0	۰		۰		•		•					0					0 (۰			•		 ۰	• •		• •		• •		 •		٠	• •			۰	• •	Þ
•	۰		۰		۰		۰					0					•		• •			 ۰		 ۰					 ۰	• •		• •		• •		 ۰	• •		• •	 ۰		۰	• •	Þ
		 	۰	• •	 ۰	• •	 ۰	• •	۰		• •	0		 ۰		 ۰						 ۰		 ۰		۰			 ۰			• •		•		 ۰	• •		• •	 ۰	• •	۰	• •	Þ
	۰		۰		۰		۰					0										 ۰		 ۰	• •	۰	• •		 ۰			• •		• •		 ۰			• •	 ۰	• •	۰	• •	Þ
		 			 ۰																																					 ٠		

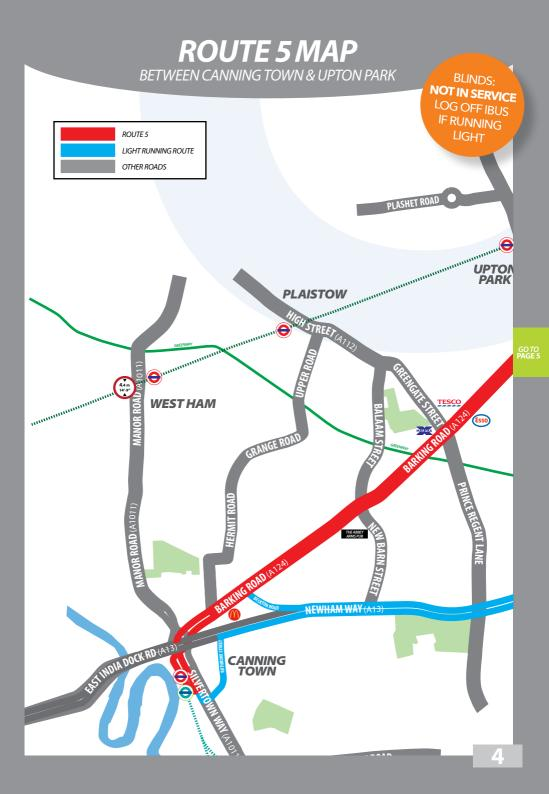
Staff use only. Not for publication. August 2017.

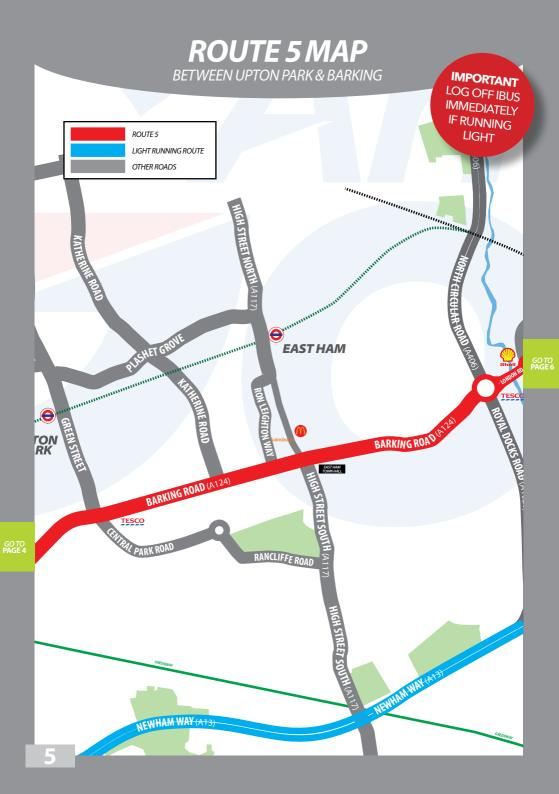
THINGS TO REMEMBER MAKE NOTES ALONG THE WAY!

• •			• •				۰	۰	0	0		۰	۰				۰	0 0			۰	۰	0 0		۰	۰	۰	0 1		۰	۰		0 0	 ۰	۰	0 0		۰		 	۰		•	۰		 ۰	• •	 ۰	•		۰	• •	•	۰	• •		•
• •	۰		• •				۰	0	0	0		۰	۰		0 0		۰	0 0			0	0	0 0		0	0	0	0 1		0	0	0	0 0	۰	۰	0 0		۰		 	۰			۰		 ۰	• •	 ۰	•		۰	• •		۰	• •		۰
• •							0	0	0	0	 	0	0				0	0 0			0	0	0 0		0	0	0	0 1		0	0		0 0	0	0			0			0			۰		 ۰	•	 ۰	•		٠	•		۰	•		•
• •							0	0	0	0	 	0	0				0	0 0			0	0	0 0		0	0	0	0 1		0	0				0			0			0								•		•	•		•	•		•
• •							0	0	0	0	 	0	0				0	0 0			0	0	0 0		0	0	0	0		0	0	0			0			0		 																	
								0	0	0	 	0	0				0				0	0	0 0			0	0	0 1		0	0				0					 	0						•					•			•		•
• •				 			0		0			0	0				0				0	0	0 0		0	0	0	0 1		0	0							0		 							•				•	•		•	•		
				 					0		 						0				0	0					0				0									 																	
• •				 				0														0																		 																	
• •											 											0													۰					 				٠													
								۰			 					 											۰								٠					 				٠		 ٠		 ٠			٠			٠			
• •		0	• •				۰	0	0	0		۰	•	0	0 0		۰	0 0			۰	0	0 0			0	۰	0 1			۰	0			۰	•	•	۰	0	•	۰	•	•	۰	•	 ۰	• •	 ۰	•		۰	• •	•	۰	0 0		۰
• •	۰	0	• •				۰	0	0	0		۰	۰		0 0		۰	• •		•	۰	0	• •			0	0			0	۰		0 0	۰	۰	• •	•	۰		 •	۰	• •	•	۰	• •	 ۰	• •	 ۰	•		۰	• •	•	۰	• •		۰
• •			• •				۰		0			۰	۰				۰				۰	0				0	•				0				۰			۰		 	۰			۰		 ۰	• •	 ۰			۰	• •		۰	• •		۰
• •			• •	 			۰		0			۰	۰				۰				0	0				0	0				0				۰			۰		 	۰			۰		 ۰		 ۰			۰	• •		۰	• •		۰
					4		_																						_																						_				_		
			I			4		3											١							E/	AD	ER	•	•			ı			3					١											LE	AD	ER		•	
						1									ī				1	YC	σ	K.	3U.	5									١		1		f					rU	UR	В	75					4	1						

Route 5 is a High-Frequency route. Headway is a measurement of the distance or time between buses. You can tell that you are on the correct Headway by using the iBus Headway indicator in the cab.

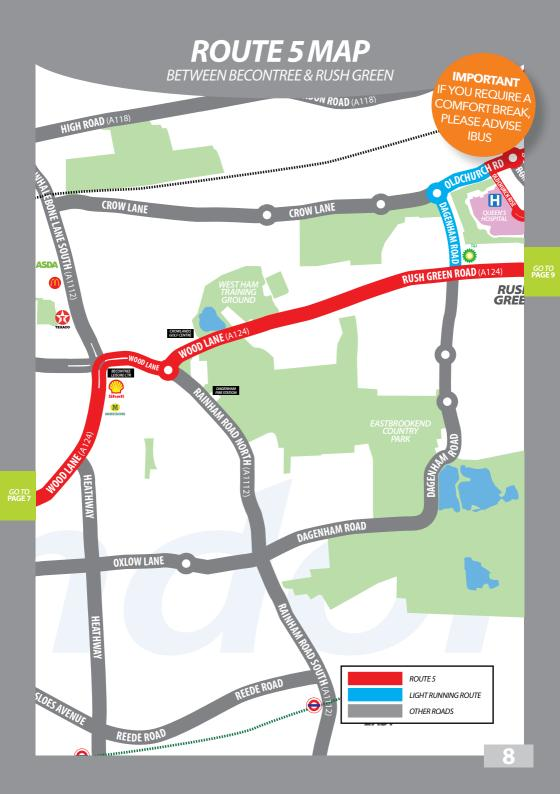
IMPORTANT: You must keep your bus as close to the middle of the indicator as possible. Take action and drop back if you are closing in to the bus in front.

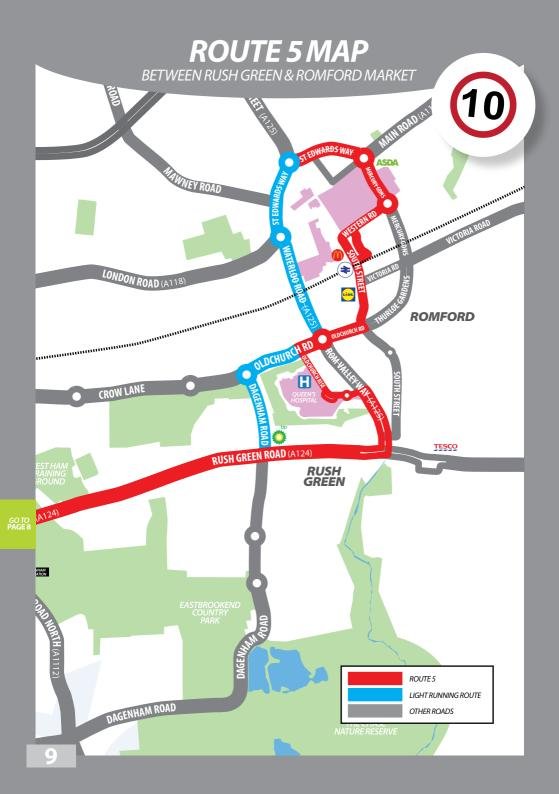












RUNNING LIGHT

RUNNING OUT OF SERVICE TO AND FROM GARAGE

IMPORTANT LOG OFF IBUS IMMEDIATELY IF RUNNING LIGHT

TO CANNING TOWN BUS STATION:

- From garage, turn onto River Road
- Turn left onto Alfreds Way and continue ahead A13
- Continue ahead onto Newham Way A13
- Turn left onto Rathbone Street
- Continue ahead onto Hallsville Road
- Turn right onto Silvertown Way A1011
- Turn left into Canning Town Bus Station to **stand**.

TO RIVER ROAD BUS GARAGE:

- From Canning Town Bus Station, exit onto Silvertown Way A1011
- Enter roundabout and turn onto Barking Road A13
- Turn right onto Beckton Road
- Continue ahead onto Newham Way A13
- Continue ahead on Newham Way and onto East Ham and Barking By-Pass A13
- Turn right onto River Road
- Turn left onto Thames Road and turn right onto Creek Road
- Turn right onto Long Reach Road and turn right onto River Road



DOUBLE DECK VEHICLES MUST NOT BE USED ON THIS ROAD

North of Silvertown Way in Canning Town

RUNNING LIGHT

RUNNING OUT OF SERVICE TO AND FROM GARAGE

BLINDS: NOT IN SERVICE LOG OFF IBUS IF RUNNING LIGHT

TO ROMFORD MARKET:

- From garage, turn onto River Road
- Turn right onto East Ham and Barking By-Pass A13
- Turn left onto Ripple Road and follow road to the right
- Turn left onto Lodge Avenue **A1153**
- Turn right onto Porters Avenue B1423
- Turn right onto Wood Lane and follow bus route towards Romford A124
- Continue ahead onto Rush Green Road A124
- Turn left onto Dagenham Road
- Turn right onto Oldchurch Road A1251
- Turn left onto Waterloo Road A125
- Continue ahead onto St Edwards Way A118
- Continue ahead onto St Edwards Way A125 to stand.

TO RIVER ROAD BUS GARAGE:

- From stand, continue ahead on St Edwards Way and circumnavigate roundabout
- Continue ahead onto St Edwards Way A125
- Continue ahead onto St Edwards Way A118
- Continue ahead onto Waterloo Road A125
- Turn right at roundabout onto Oldchurch Road A1251
- ♦ Turn left onto Dagenham Road
- Turn right onto Rush Green Road A124
- Continue ahead onto Wood Lane A124
- Turn left onto Porters Avenue B1423
- ♦ Turn left onto Lodge Avenue A1153
- Turn left onto Ripple Road
- Turn right onto East Ham and Barking By-Pass A13
- Turn left onto River Road
- Turn left onto Thames Road and turn right onto Creek Road
- 📍 Turn right onto Long Reach Road and turn right onto River Road

ROUTE DIRECTIONS

RUNNING IN SERVICE

IMPORTANT
PLEASE ENSURE
YOU USE YOUR
RIBAS KEY ON
EVERY TRIP

TO CANNING TOWN BUS STATION:

- From **stand** on St Edwards Way, serve **stop E**, then ahead to roundabout
- At Main Road roundabout, 2nd exit onto Mercury Gardens A1251
- At next roundabout, 3rd exit onto Western Road
- Turn left onto Chandlers Way (one-way system)
- Follow the road to the right onto Eastern Road (buses only)
- At junction, turn left onto South Street and past Romford station
- At traffic light, turn right onto Oldchurch Road A1251
- At roundabout, take 2nd exit onto Oldchurch Road
- At next traffic light, turn left onto Oldchurch Rise towards Queen's Hospital
- Continue ahead onto private road in hospital grounds
- ♦ Turn right onto slip road (buses only) to serve Queen's Hospital stop
- Exit slip road and turn right onto Rom Valley Way to roundabout
- At roundabout, take 2nd exit onto Rom Valley Way
- At traffic light, turn right onto Rom Valley Way and continue ahead A125
- At traffic light (Roneo Corner), turn right onto Rush Green Road A124
- Continue ahead onto Wood Lane A124
- At roundabout, take 2nd exit onto Wood Lane A124
- At traffic light, turn left onto Wood Lane A124
- Continue ahead past Morrisons onto Wood Lane A124
- Continue ahead onto Longbridge Road A124
- Follow the road to the left onto Longbridge Road A124
- Continue ahead past Stagecoach bus garage onto Longbridge Road A124
- At traffic light, continue ahead onto roundabout (Town Centre lane)
- After Barking station, follow the road to the right onto Cambridge Road
- At mini-roundabout, take 1st exit onto Cambridge Road
- At traffic light, take filter lane and turn left onto Linton Road
- Follow the road to the right onto London Road
- At traffic light, continue ahead onto the bus lane past The Lighted Lady
- Follow the road to the left onto London Road A124
- At North Circular roundabout, take 2nd exit onto Barking Road A124
- Continue ahead past East Ham Town Hall onto Barking Road A124
- Continue ahead past the Esso station onto Barking Road A124
- Continue ahead past McDonalds onto Barking Road A124
- At traffic light before A13 flyover, left onto Canning Town roundabout
- At Canning Town roundabout, 2nd exit onto bus station slip road
- Follow the road to Canning Town bus station

ROUTE DIRECTIONS

RUNNING IN SERVICE

NEVER
DIVERT OFF
LINE-OF-ROUTE
UNLESS ADVISED
BY IBUS

TO ROMFORD MARKET:

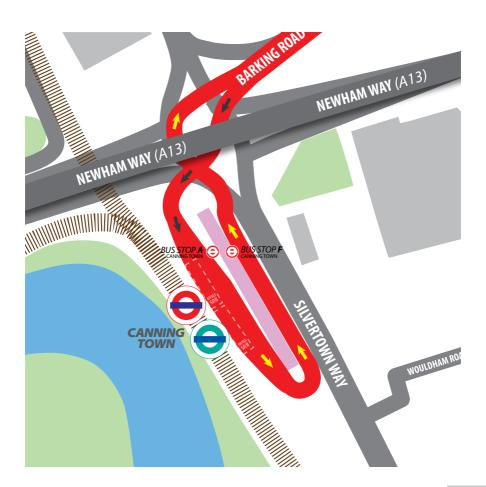
- From **stand**, turn left in Canning Town bus station, serve **stop F**
- Continue ahead onto Silvertown Way A1011
- At Canning Town roundabout keep right under A13 flyover
- On roundabout, take 3rd exit onto Barking Road A124
- Continue ahead past McDonalds onto Barking Road A124
- Continue ahead past the Esso station onto Barking Road A124
- Continue ahead past East Ham Town Hall onto Barking Road A124
- At North Circular roundabout, take 3rd exit towards Barking town centre A124
- At Lighted Lady roundabout, take 2nd exit onto Abbey Road A124
- At traffic light, turn left onto London Rd and follow the road left onto Linton Rd
- At traffic light, turn right onto Cambridge Road
- At mini-roundabout, take 1st exit onto Cambridge Road
- Follow the road to the left onto Station Parade and past Barking station
- 🖕 At roundabout, take *3rd exit* onto Longbridge Road **A124**
- Continue ahead past Stagecoach bus garage onto Longbridge Road A124
- Follow the road to the right onto Longbridge Road A124
- Continue ahead past Lidl onto Longbridge Road A124
- Continue ahead onto Wood Lane A124
- Continue ahead past Morrisons onto Wood Lane A124
- At traffic light, turn right onto Wood Lane A124
- At roundabout, take 1st exit onto Wood Lane A124
- Continue ahead onto Rush Green Road A124
- At BP station, continue ahead onto Rush Green Road A124
- At traffic light (Roneo Corner), keep and turn left onto Rom Valley Way **A125**
- Continue ahead on Rom Valley Road and take slip road left to Queen's Hospital
- At roundabout, 3rd exit (straight ahead) onto private road in hospital grounds
- ontinue ahead onto Oldchurch Rise
- At traffic light, turn right onto Oldchurch Road
- At roundabout, 2nd exit onto Oldchurch Road A1251
- At traffic light, turn left onto South Street and past Romford station
- Continue ahead onto South Street (one-way system, bus and pedestrian zone)
- Follow road to the right onto Western Road
- At roundabout, 1st exit onto Mercury Gardens A1251
- 🛉 At Main Road roundabout, 1st exit onto St Edwards Way **A118**
- At roundabout, circumnavigate 4th exit onto St Edwards Way to stand

CANNING TOWN BUS STATION

From Romford Market. Proceed from Barking Road, under the A13 overpass and onto the 'buses only' slip road. Set down at *BUS STOP A* in Canning Town bus station for *CANNING TOWN STATION*. Proceed to bus stand marked stand W on the right-hand side after Stop A.

Towards Romford Market. Depart stand and serve *BUS STOP F* in Canning Town bus station, then proceed to exit onto Silvertown Way.

No more than 3 buses scheduled at any one time. Blind display: CANNING TOWN.



CANNING TOWN

HERMIT ROAD CURTAILMENT POINT

IMPORTANT LOG OFF IBUS IMMEDIATELY IF RUNNING LIGHT

From Romford Market. Proceed from Barking Rd, Beckton Rd, Bernard Cassidy St, Morgan St and Trinity Gdns to stand. Set down in Barking Rd at **BUS STOP P.**

Towards Romford Market. Depart via Trinity Gardens, Hermit Road, Barking Road, Beckton Road, Bernard Cassidy Street and Morgan Street to Barking Road. Serve *BUS STOP S*.

Public stand for 3 buses on south side of Trinity Gardens on Hermit Road. **Blind display:** *CANNING TOWN, BARKING ROAD*.



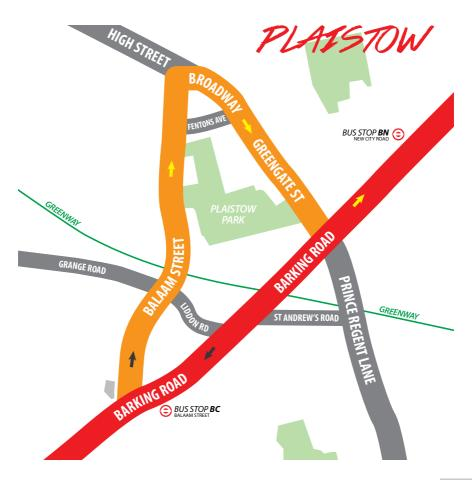
PLAISTOWBALAAM STREET CURTAILMENT POINT

CURTAILMENT POINT TOWARDS **CANNING TOWN.** TURNING POINT ONLY

From Romford Market. Proceed from Barking Road via Balaam Street, Broadway and Greengate Street. Set down in Barking Road at *BUS STOP BC*.

Towards Romford Market. Proceed down Greengate Street, turn left on Barking Road and serve *BUS STOP BN*.

Turning point only. Do not stand. Blind display: PLAISTOW, BALAAM STREET.



UPTON PARK BOLEYN CURTAILMENT POINT

SWITCH THE **ENGINE OFF**

STAND

WHILST AT THE From Romford Market. Proceed from Barking Road via Boundary Rd and Claughton Road to stand. Set down in Barking Rd at BUS STOP P.

Towards Romford Market. Turn right on Barking Road and serve BUS STOP O.

Public stand on west side of Claughton Road. Blind display: UPTON PARK, BOLEYN.



EAST HAM EAST HAM TOWN HALL CURTAILMENT POINT

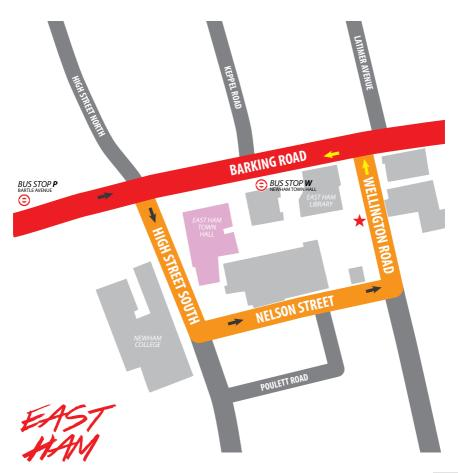
SWITCH THE
ENGINE OFF
WHILST AT THE
STAND

From Canning Town. Proceed from Barking Road via High Street South, Nelson Street and Wellington Road to stand. Set down in Barking Road at **BUS STOP P.**

Towards Canning Town. Turn left onto Barking Road and serve **BUS STOP W.**

Public stand for four buses on west side of Wellington Road.

Blind display: EAST HAM, NEWHAM TOWN HALL



EAST HAMRON LEIGHTON WAY CURTAILMENT POINT

IMPORTANT
IF YOU REQUIRE A
COMFORT BREAK,
PLEASE ADVISE
IBUS

From Romford Market. Proceed from Barking Road via Ron Leighton Way to stand. Set down in Barking Road at BUS STOP W.

Towards Romford Market. Depart stand and continue ahead on Ron Leighton Way, circumnavigate the roundabout back onto Ron Leighton Way and turn left on Barking Road and serve *BUS STOP S*.

Public stand in lay-by on west side of Ron Leighton Way south of Wakefield Street. **Blind display:** NEWHAM TOWN HALL.



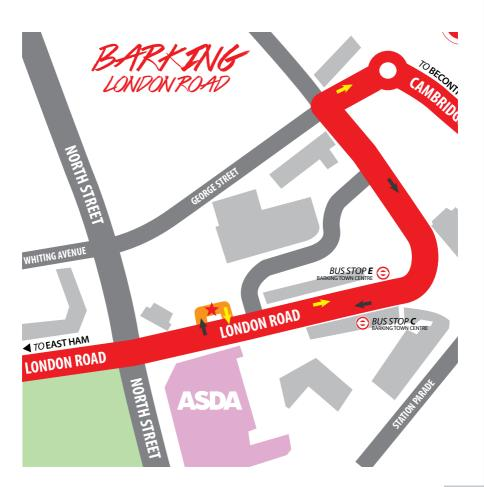
BARKINGLONDON ROAD CURTAILMENT POINT

NEVER
DIVERT OFF
LINE-OF-ROUTE
UNLESS ADVISED
BY IBUS

From Romford Market. Proceed London Road via London Road Bus Stand to stand. Set down in Barking Road at *BUS STOP C*.

Towards Romford Market. Depart stand and turn left onto Barking Road and serve *BUS STOP E*.

Private stand for nine buses in bus parking area on north side of London Road. **Blind display:** *BARKING*.



BARKING STATION

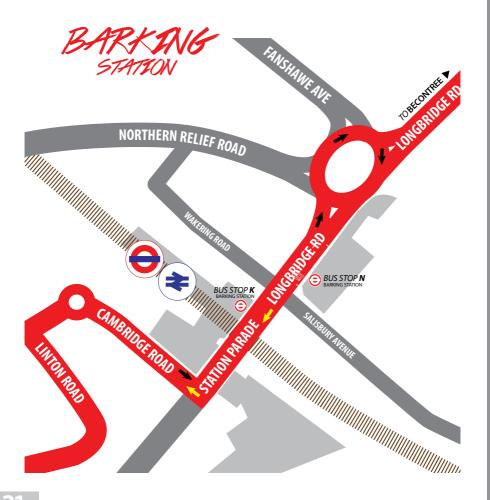
CURTAILMENT POINT AND BUS STOPS

SWITCH THE ENGINE OFF WHILST AT THE STAND

From Canning Town. Proceed from Station Parade via Longbridge Road (circumnavigate roundabout at junction with Fanshawe Avenue) to stand. Set down in Barking Road at BUS STOP K.

Towards Canning Town. Proceed ahead and serve BUS STOP N.

Public stand on for three buses on the east side of Longbridge Rd, commencing at a point opposite 'The Spotted Dog' public house. **Blind display:** BARKING.



BENNETT'S CASTLE LANE

CURTAILMENT POINT AND BUS STOPS

CURTAILMENT POINT TOWARDS ROMFORD. TURNING POINT ONLY

From Canning Town. Proceed from Wood Lane via Valence Avenue, Green Lane, Bennett's Castle Lane and Becontree Avenue to stand. Set down in Wood Lane at *BUS STOP EE*.

Towards Canning Town. Proceed ahead on Becontree Avenue, Valence Avenue and Porters Avenue to Wood Lane and serve *BUS STOP WS*.

Public stand for one bus on north side of Becontree Avenue outside Brocklebank Lodge. **Blind display:** BENNETT'S CASTLE LANE.



FIVE ELMS ROAD CURTAILMENT POINT

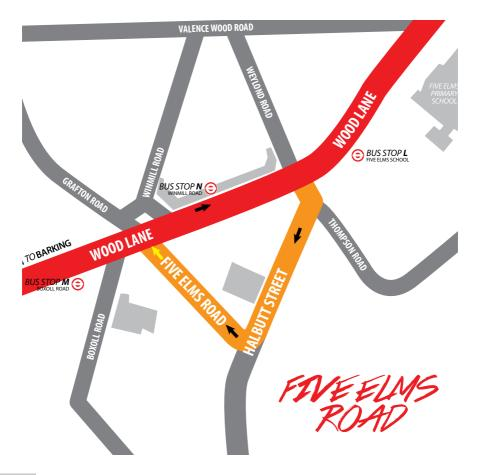
TURNING POINT ONLY. **BUSES MUST NOT**

STAND. From Canning Town & Romford Market. Proceed from Wood Lane via Thompson Rd, Halbutt St and Five Elms Rd to stand. Set down in Wood Lane at BUS STOP N from Canning Town and BUS STOP L from Romford Market.

Towards Romford Market. Turn right onto Wood Lane and serve BUS STOP N.

Towards Canning Town. Turn left onto Wood Lane and serve BUS STOP M.

Turning point only. Do not stand. Blind display: FIVE ELMS.



BECONTREE HEATH

BUS STATION & CURTAILMENT POINT

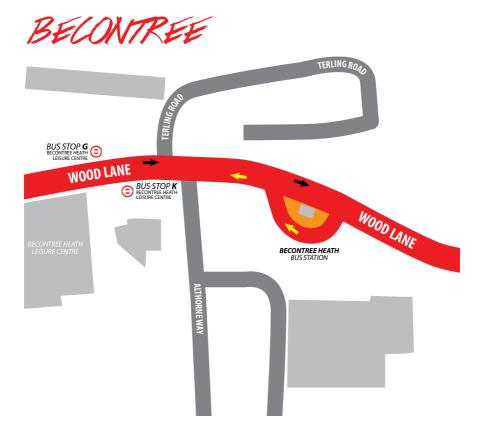
CURTAILMENT POINT TOWARDS ROMFORD. TURNING POINT ONLY

From Canning Town & Romford Market. Proceed from Wood Lane via Becontree Heath Bus Station to stand. Set down in Wood Lane at BUS STOP G from Canning Town and BUS STOP H from Romford Market.

Towards Romford Market. Turn right onto Wood Lane and serve BUS STOP R.

Towards Canning Town. Turn left onto Wood Lane and serve BUS STOP K.

Private stand for 4 buses standing abreast in marked bays in bus station on south side of Wood Lane. **Blind display: BECONTREE HEATH.**



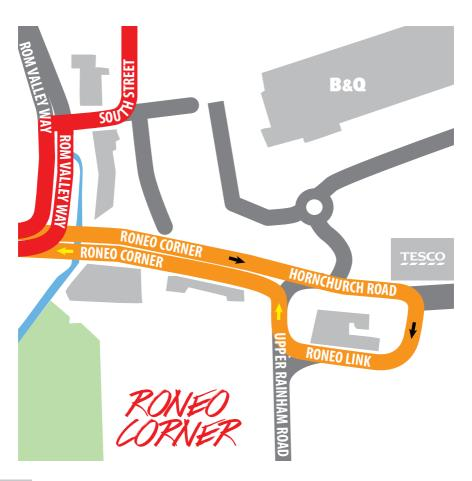
RONEO CORNER CURTAILMENT POINT

CURTAILMENT POINT TOWARDS ROMFORD. TURNING POINT ONLY

From Canning Town. Proceed from Rush Green Road via Roneo Corner, Hornchurch Road, Roneo Link and Roneo Corner departing to Rush Green Road. Set down in Rush Green Road at *BUS STOP RW*.

Towards Canning Town. Proceed ahead on Rush Green Rd and serve BUS STOP RU.

Turning point only. Do not stand. Blind display: RONEO CORNER.



ROMFORD STATION

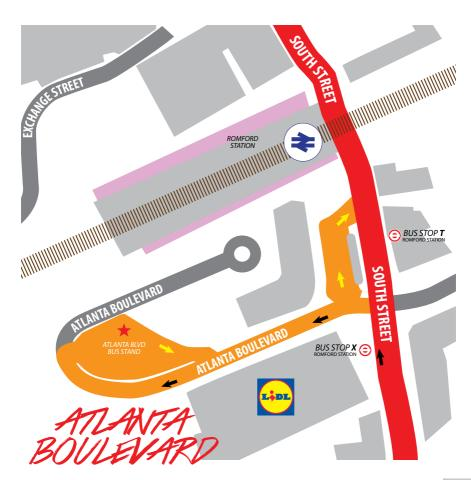
ATLANTA BOULEVARD & BUS STOPS

IMPORTANT LOG OFF IBUS IMMEDIATELY IF RUNNING LIGHT

From Canning Town. Proceed from South Street via Atlanta Boulevard to stand. Set down passengers at *BUS STOP X*.

To Canning Town. Depart via Atlanta Boulevard and Romford Station Forecourt to South Street. Pick up passengers at *BUS STOP T*.

Private stand for 15 buses in marked bays in Bus Parking Area in Atlanta Boulevard on south side of Romford Station. **Blind display:** *ROMFORD STATION*.



ROMFORD MARKET

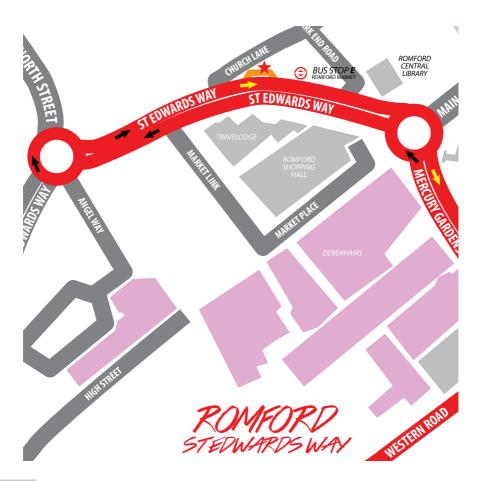
ST EDWARDS WAY BUS STAND

SWITCH THE ENGINE OFF WHILST AT THE STAND

From Canning Town. Proceed from St Edwards Way via roundabout, St Edwards Way Bus Stand to stand. Set down passengers at BUS STOP L.

To Canning Town. Depart St Edwards Way Bus Stand onto St Edwards Way. Pick up passengers at *BUS STOP E*.

Public stand for five buses in bus parking area on north side of St Edward's Way, at the junction with Church Lane. **Blind display:** *ROMFORD MARKET*.



LOCAL HAZARDS & POINTS TO NOTE

SEE RISK ASSESSMENT VIEWABLE UPON REQUEST

Always communicate in advance with iBus if you are late for any reason.

OFFSIDE PARKING | ROMFORD MARKET

Offside parking may be needed if bus stand is busy. Risk of stepping off bus into path of other buses. Wear Hi Vis at all times in the bus station.

BUSY BUS STATION | WESTERN ROAD/SOUTH STREET

Very busy bus station often people running for the bus. Beware a lot of bars and restaurants in area. High risk of drunk pedestrians. Risk of collision with pedestrian if mirrors are not constantly checked before pulling away.

CAUTION | OLDCHURCH RISE

Sharp left turn from Oldchurch Road onto Oldchurch Rise and road narrows through bus gate.

SPEED LIMIT | QUEEN'S HOSPITAL GROUNDS

10MPH speed limit when serving bus stop Queen's Hospital on slip road.

OVERHANGING TREES | RUSH GREEN ROAD/WOOD LANE

Extra care & caution required. Report any issues to CentreComm via Code Red.

OFFSIDE PARKING | BECONTREE BUS STAND

Offside parking may be needed if bus stand is busy. Risk of stepping off bus into path of other buses. Wear Hi Vis at all times in the bus station.

BUSY BUS STOPS | WOOD LANE

Busy bus stops often people running for the bus. Risk of collision with pedestrian if mirrors are not constantly checked before pulling away.

RISK OF COLLISION | WOOD LANE

Risk of collision as you turn left as you will need to cut over lane two.

NARROW LANES | ILFORD LANE

Barking roundabout narrow lanes risk of collision. Approach with caution and watch for cyclists coming down on your inside as you take it wide.

LOCAL HAZARDS & POINTS TO NOTE

SEE RISK ASSESSMENT VIEWABLE UPON REQUEST

BUSY BUS STATION | BARKING STATION

Very busy bus station often people running for the bus or for the trains. Risk of collision with pedestrians if mirrors are not constantly checked.

TIGHT TURN | CAMBRIDGE RD/LINTON RD

Tight turn with narrow lanes risk of collision.

LANES MERGE | ABBEY ROAD

Busy junction lanes merge into one lane.

FAST MOVING TRAFFIC | A406 JUNCTION, BARKING

Busy junction, fast moving traffic. Extra care and caution to be taken.

VERY BUSY BUS STOPS | BARKING ROAD

Very busy bus stops often people running for the bus. Risk of collision with pedestrian if mirrors are not constantly checked before pulling away.

RISK OF COLLISION CANNING TOWN BUS STATION

Very busy bus stops as is a major bus station. Often people running for the bus. Risk of collision with pedestrian if mirrors are not constantly checked before pulling away. Drivers advised to check nearside before closing doors and to check both mirrors before pulling away Speed limit 10MPH.

RISK OF COLLISION CANNING TOWN BUS STATION

Offside parking only. Risk of stepping off bus into path of other buses. Drivers advised via route guide to ensure the wear Hi Vis at all times in the bus station and look before exiting the bus.

OTHER INFORMATION

CODES AND EMERGENCY RADIO PROCEDURES

REMAIN CALM: GIVE ACCURATE INFORMATION. WE'RE HERE TO ASSISTI

ROUTE 5 | CURTAILMENT ABBREVIATIONS:

Canning Town, Hermit Road

RM	Romford Market	RS	Romford Station
RC	Roneo Corner	ВН	Becontree Heath
FER	Five Elms Road	BCL	Bennett's Castle Lane
BS	Barking Station	BLR	Barking, London Road
EH	East Ham	EHN	East Ham, Town Hall
UPB	Upton Park, Boleyn	PSW	Plaistow

CTS

Canning Town Station

FACILITIES | BETWEEN CANNING TOWN & ROMFORD

Canning Town.

CTH

Romford Market.

See front counter or consult iBus for toilet codes as they may change.

CODE RED | EMERGENCY RADIO PROCEDURE

If you require the Emergency Services to attend your vehicle (for example in the event of passenger injury, assault or major RTA), you should contact CentreComm using the radio's Code Red facility. To call CentreComm, hold down the Code Red button on your vehicle's radio for at least 1 second until you hear a ringing tone to indicate that your call has been connected. Hold down the foot switch in the cab when you are speaking, and end what you have to say with the word "over" to indicate that you expect a response, or "over and out" if this is the end of your communication. Release the foot switch when you are not speaking. Remember to speak slowly and clearly. Note that you will usually receive a radio call from your depot shortly after you make a Code Red call. You should not use the radio whilst the vehicle is in motion.



Call your garage for non-emergency, mechanical defects, help or advise



Call CentreComm for non-emergency, incident reporting or diversions



Call CentreComm for emergency services, passenger injury or assault